





Eye level: Direction of view: Nearest turbine:

280344 E 828186 N 305.66 m AOD 189° 5.7 km

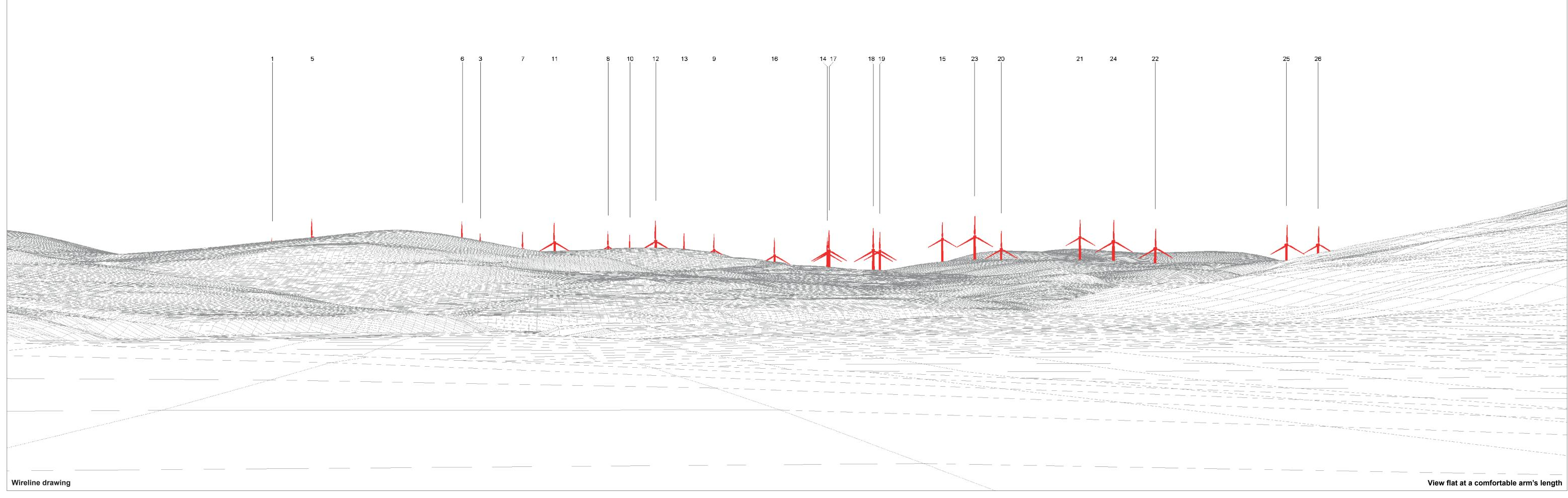
Horizontal field of view: Principal distance Paper size: Correct printed image size: 820 x 130 mm

522 mm 841 x 297 mm (half A1) Camera: Lens: Camera height: Date and time:

Canon EOS 6D Mark II EF50mm f/1.4 USM 1.5 m AGL 20/06/2024, 12:16:12

Reproduced from Ordnance Survey digital data © Crown copyright and database rights 2025. All rights reserved. Licence number AC0000808122.

Figure: 5.23.b Viewpoint 7: Tomatin



280344 E 828186 N 305.66 m AOD 189° 5.7 km

Horizontal field of view: Principal distance Paper size: Correct printed image size: 820 x 260 mm

53.5° (planar projection) 812.5 mm 841 x 297 mm (half A1)

Camera: Lens: Camera height: Date and time:

Canon EOS 6D Mark II EF50mm f/1.4 USM 1.5 m AGL 20/06/2024, 12:16:12

Reproduced from Ordnance Survey digital data © Crown copyright and database rights 2025. All rights reserved. Licence number AC0000808122.

Figure: 5.23.c Viewpoint 7: Tomatin



280344 E 828186 N 305.66 m AOD 189° 5.7 km

Horizontal field of view:53.5° (planar projection)Principal distance812.5 mmPaper size:841 x 297 mm (half A1)Correct printed image size:820 x 260 mm

Camera: Lens: Camera height: Date and time:

Canon EOS 6D Mark II EF50mm f/1.4 USM 1.5 m AGL 20/06/2024, 12:16:12

Reproduced from Ordnance Survey digital data © Crown copyright and database rights 2025. All rights reserved. Licence number AC0000808122.

Figure: 5.23.d Viewpoint 7: Tomatin



280344 E 828186 N 305.66 m AOD 189° 5.7 km

Horizontal field of view:53.5° (planar projection)Principal distance812.5 mmPaper size:841 x 297 mm (half A1)Correct printed image size:820 x 260 mm

Camera: Lens: Camera height: Date and time:

Canon EOS 6D Mark II EF50mm f/1.4 USM 1.5 m AGL 20/06/2024, 12:16:12

Reproduced from Ordnance Survey digital data © Crown copyright and database rights 2025. All rights reserved. Licence number AC0000808122.

Figure: 5.23.e Viewpoint 7: Tomatin



280340 E 828391 N 305.66 m AOD 189° 5.9 km

Horizontal field of view: Principal distance Paper size: Correct printed image size: 820 x 260 mm

53.5° (planar projection) 812.5 mm 841 x 297 mm (half A1)


Camera: Lens: Camera height: Date and time:

Canon EOS 6D Mark II EF50mm f/1.4 USM 1.5 m AGL 03/10/2024, 06:55:42

Reproduced from Ordnance Survey digital data © Crown copyright and database rights 2025. All rights reserved. Licence number AC0000808122.



Figure: 5.23.f Viewpoint 7b (Night): Tomatin



280340 E 828391 N 305.66 m AOD 189° 5.9 km

Horizontal field of view: Principal distance Paper size: Correct printed image size: 820 x 260 mm

53.5° (planar projection) 812.5 mm 841 x 297 mm (half A1)


Camera: Lens: Camera height: Date and time:

Canon EOS 6D Mark II EF50mm f/1.4 USM 1.5 m AGL 03/10/2024, 06:55:42

Reproduced from Ordnance Survey digital data © Crown copyright and database rights 2025. All rights reserved. Licence number AC0000808122.



Figure: 5.23.g Viewpoint 7b (Night): Tomatin



280340 E 828391 N 305.66 m AOD 189° 5.9 km

Horizontal field of view: Principal distance Paper size: Correct printed image size: 820 x 260 mm

53.5° (planar projection) 812.5 mm 841 x 297 mm (half A1)

Camera: Lens: Camera height: Date and time:

Canon EOS 6D Mark II EF50mm f/1.4 USM 1.5 m AGL 03/10/2024, 06:55:42

Reproduced from Ordnance Survey digital data © Crown copyright and database rights 2025. All rights reserved. Licence number AC0000808122.



Figure: 5.23.h Viewpoint 7b (Night): Tomatin